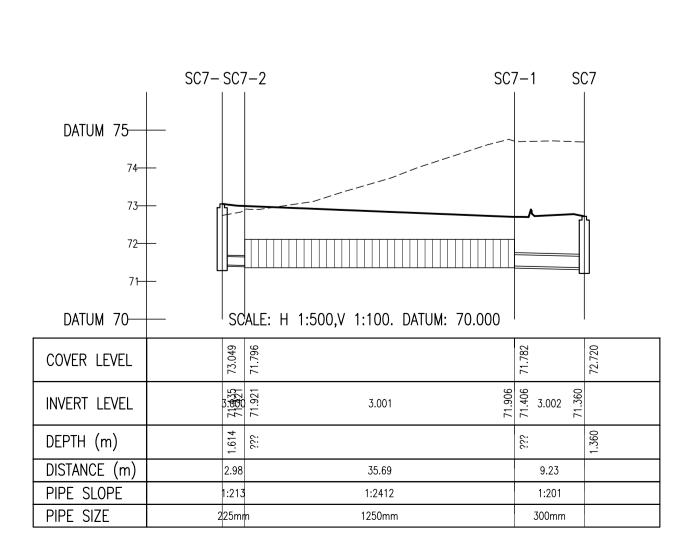
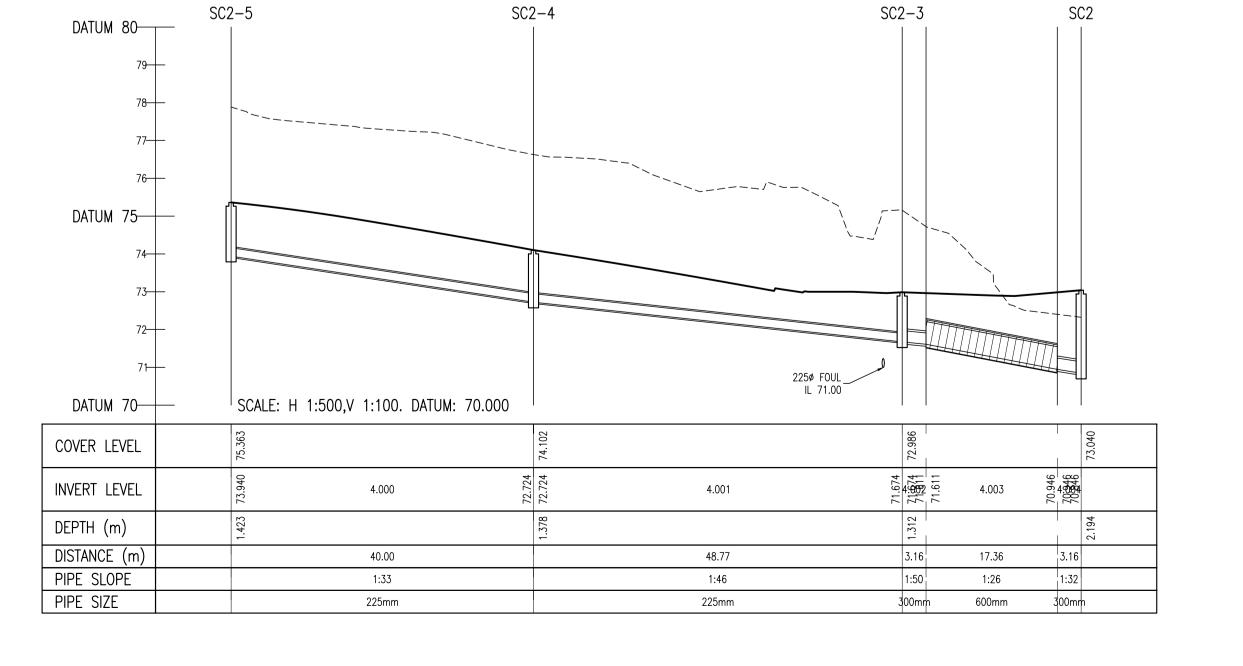



SC8-1







 ALL LEVELS ARE IN METRES AND ARE RELATED TO ORDNANCE DATUM

CONTRACTOR SHALL SATISFY HIMSELF AS TO THE ACCURACY OF PAVEMENT LEVELS ON SITE PRIOR TO COMMENCEMENT OF WORKS ON SITE

ALL WORKS TO BE CONSTRUCTED IN
 ACCORDANCE WITH THE NRA SPECIFICATION FOR
 DOAD WORKS LINE ESS NOTED OTHERWISE.

ROAD WORKS UNLESS NOTED OTHERWISE

6. MANHOLE COVER LEVELS ARE TO CONFORM

MANHOLE COVER LEVELS ARE TO CONFOR WITH FINISHED ROAD AND PATH LEVELS

5. THIS DRAWING IS FOR PLANNING PURPOSES

WITH FINISHED HOAD AND FATH LEVELS

7. WHERE COVER TO PIPE IS LESS THAN 1200mm (ROAD/PATH/VERGE) OR 900mm (OPEN SPACE) SURROUND PIPE IN MINIMUM 150mm CONCRETE

KEY

EXISTING GROUND PROFILE PROPOSED GROUND PROFILE

REV. DATE DESCRIPTION BY CHKD.

PLANNING

DESIGNED BK PREPARED APR 2019

DATE ICD CHECKED DJR

DUBLIN OFFICE Ormond House,
Upper Ormond Quay, Dublin 7, Ireland.

DUBLIN OFFICE Ormond House,
Upper Ormond Quay, Dublin 7, Ireland.
PHONE +353 1 400 4000
FAX +353 1 400 4050

WATERFORD OFFICE Unit 2, The Chandlery,
1-2 O' Connell Street, Waterford, Ireland.

DBFL Consulting Engineers EMAIL info@dbfl.ie SITE www.dbfl.ie

PHONE +353 51 309 500

ROJECT

LANDS AT CAPDOO, CLANE, CO.

KILDARE

LONGITUDINAL SECTIONS
THROUGH SURFACE
WATER SHEET 6

ARDSTONE RESIDENTIAL FUND

SCALE 1:500 @A1 FILE REF. 162074-3020

DRG. NO. 162074-3036 .